Twin Diamond Plaza

4717, Covington Hwy, Decatour, GA 30035.

Dekalb County

Stormwater Management Report

Prepared By:	Date: 23 th August 2006

1.0 Introduction

The proposed Twin Diamond Plaza is located on the west side of Covington Highway, Decatour, near to Lamar Street. The property has approximately 218 frontage on Covington Highway and area is 2,23 acres. The property is rezoned from C1(cond) to C1. It was also decided during the rezoning, that the developer shall provide a 50 foot transitional zone along the west and south property line as well as a retaining wall to be installed on 3 sides so as to avoid removing too many trees.

2.0 Existing Conditions

The existing site is currently of 2.23 acres of which 1.48 acres is being disturbed. The total coverage shall be 1.25 Acres which is 55% of the total area.

The Predevelopment condition consists of the site having good amount of trees and covered with dense grass. There is natural channel observed starting from the North Easter corner and coming up to the South West corner. The difference in existing grade between the NE corner at the road and SW corner at the back is 29 feet.

3.0 Sizing Criteria

For the storm water management design, Section 2.3 of the Dekalb County Storm water Management Manual was referred.

Stormwater Management	Facility	Design Free	Design Frequency			
Culverts, Open Channels and C Systems	Conveyance	100-year	100-year			
Storage Facilities			All intensities up to and including the 100-year using reservoir routing techniques			
Inlets		10-year	10-year			
Erosion & Sediment Control		25-year				
Water Quality		1.2 inches of rain				
24-hour Volumes (inches)						
<u>2-year</u> <u>5-year</u>	<u>10-year</u>	<u>25-year</u>	<u>50-year</u>	<u>100-year</u>		
4.1 4.8	5.5	6.5	7.2	7.9		

Note: All drainage system design shall be checked using the 100-year design rainfall frequency to be sure structures are not flooded or increased damage does not occur to the highway or adjacent property.

4.0 Post Development Stage

It was also decided during the rezoning, that the developer shall provide a 50 foot transitional zone along the west and south property line as well as a retaining wall to be installed on 3 sides so as to avoid removing too many trees. Also, sufficient landscaping is provided in the parking area. Since the existing natural channel is being disturbed, a 24" ADS pipe is proposed to take the Stormwater from the point where it is stopped to the point where the runoff can rejoin the existing channel. Sufficient care is taken to ensure no erosion takes place by having energy dissipaters and apron.

1 inlet structure from the road as well as 3 inlet structures in the parking area is provided. The run off is taken through a series of pipes, with size ranging from 15" ADS to 24" ADS, to a retention pond situated on the South West corner. The retention tank with vertical CMU retaining walls, has an area of approximately 2500 sft and ht of 6 ft total and retention ht of 2 feet.

Note: The runoff from adjacent lot, which was entering into the lot, is diverted using 24" ADS pipe as mentioned before. However this inflow is not taken into account as the discharge will remain same in both pre and post stage.

The routing and sizing is calculated using HydroCAD software. TR 20 method is adopted. The Rainfall taken is Type II 24 Hr.

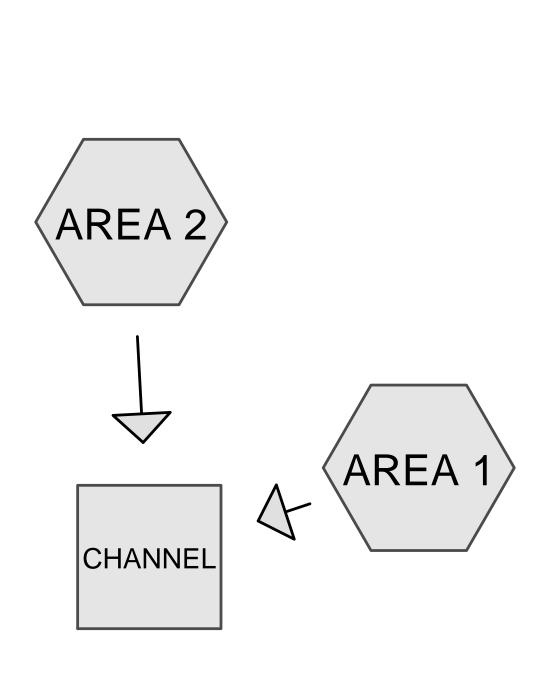
The reports of the HydroCAD calculations are provided.

5.0 Summary

This Site has been designed to meet all the requirements of Dekalb County, Georgia. The retention pond is designed for storing 1.2 inches of rainfall, as required for Water Quality and the reservoir routing was done for 100 year storm event. The end peak discharge in the Post Development is kept less than the Pre Development stage.

Pre Development Stage

Run off Calculations











Prepared by ______ HydroCAD® 6.10 s/n 002204 © 1986-2002 Applied Microcomputer Systems

Time span=5.00-20.00 hrs, dt=0.05 hrs, 301 points
Runoff by SCS TR-20 method, UH=SCS, Type II 24-hr Rainfall=7.90"
Reach routing by Stor-Ind+Trans method - Pond routing by Stor-Ind method

Subcatchment AREA 1: SETriangular Area of Site

Runoff Area=62,533 sf Runoff Depth=3.93"

Length=200' Tc=12.6 min CN=69 Runoff= 8.52 cfs 0.470 af

Subcatchment AREA 2: NW Triangular Area of Site

Runoff Area=34,605 sf Runoff Depth=3.93"

Length=150' Tc=10.0 min CN=69 Runoff= 5.12 cfs 0.260 af

Reach CHANNEL: R1Peak Depth= 1.02' Max Vel= 7.8 fps Inflow= 13.50 cfs 0.731 af n=0.025 L=451.0' S=0.0420 '/' Capacity=198.74 cfs Outflow= 13.08 cfs 0.730 af

Total Runoff Area = 2.230 ac Runoff Volume = 0.731 af Average Runoff Depth = 3.93"

Prepared by _____

HydroCAD® 6.10 s/n 002204 © 1986-2002 Applied Microcomputer Systems

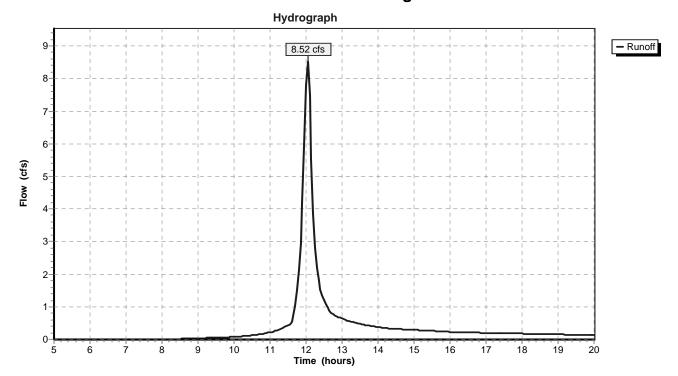
Subcatchment AREA 1: SETriangular Area of Site

Runoff = 8.52 cfs @ 12.05 hrs, Volume= 0.470 af, Depth= 3.93"

Runoff by SCS TR-20 method, UH=SCS, Time Span= 5.00-20.00 hrs, dt= 0.05 hrs Type II 24-hr Rainfall=7.90"

	Α	rea (sf)	CN [Description		
		62,533	69 5	50-75% Gra	ass cover, F	Fair, HSG B
(Tc min)	Length (feet)	Slope (ft/ft)	Velocity (ft/sec)	Capacity (cfs)	Description
	12.6	200	0.0800	0.3		Sheet Flow, AREA1 Grass: Dense n= 0.240 P2= 4.10"

Subcatchment AREA 1: SETriangular Area of Site



Prepared by _____

HydroCAD® 6.10 s/n 002204 © 1986-2002 Applied Microcomputer Systems

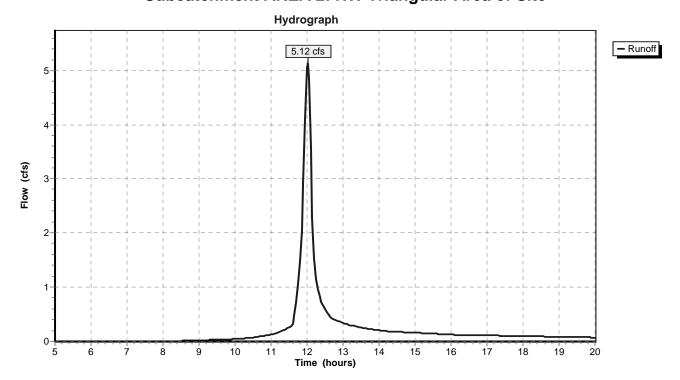
Subcatchment AREA 2: NW Triangular Area of Site

Runoff = 5.12 cfs @ 12.02 hrs, Volume= 0.260 af, Depth= 3.93"

Runoff by SCS TR-20 method, UH=SCS, Time Span= 5.00-20.00 hrs, dt= 0.05 hrs Type II 24-hr Rainfall=7.90"

	Α	rea (sf)	CN	Description				
34,605 69 50-75% Grass cover, Fair, HSG B								
(m		Length (feet)	Slope (ft/ft	,	Capacity (cfs)	Description		
10	0.0	150	0.0800	0.2		Sheet Flow, AREA1 Grass: Dense n= 0.240 P2= 4.10"		

Subcatchment AREA 2: NW Triangular Area of Site



Prepared by _____

HydroCAD® 6.10 s/n 002204 © 1986-2002 Applied Microcomputer Systems

Reach CHANNEL: R1

Inflow Area = 2.230 ac, Inflow Depth = 3.93"

Inflow = 13.50 cfs @ 12.03 hrs, Volume= 0.731 af

Outflow = 13.08 cfs @ 12.06 hrs, Volume= 0.730 af, Atten= 3%, Lag= 1.6 min

Routing by Stor-Ind+Trans method, Time Span= 5.00-20.00 hrs, dt= 0.05 hrs

Max. Velocity= 7.8 fps, Min. Travel Time= 1.0 min Avg. Velocity = 2.9 fps, Avg. Travel Time= 2.6 min

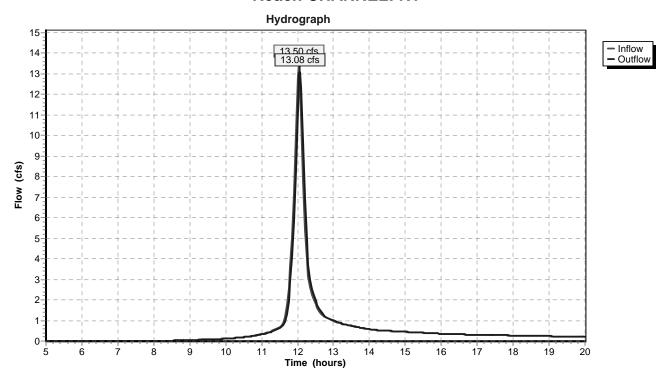
Peak Depth= 1.02'

Capacity at bank full= 198.74 cfs

Inlet Invert= 950.00', Outlet Invert= 931.06'

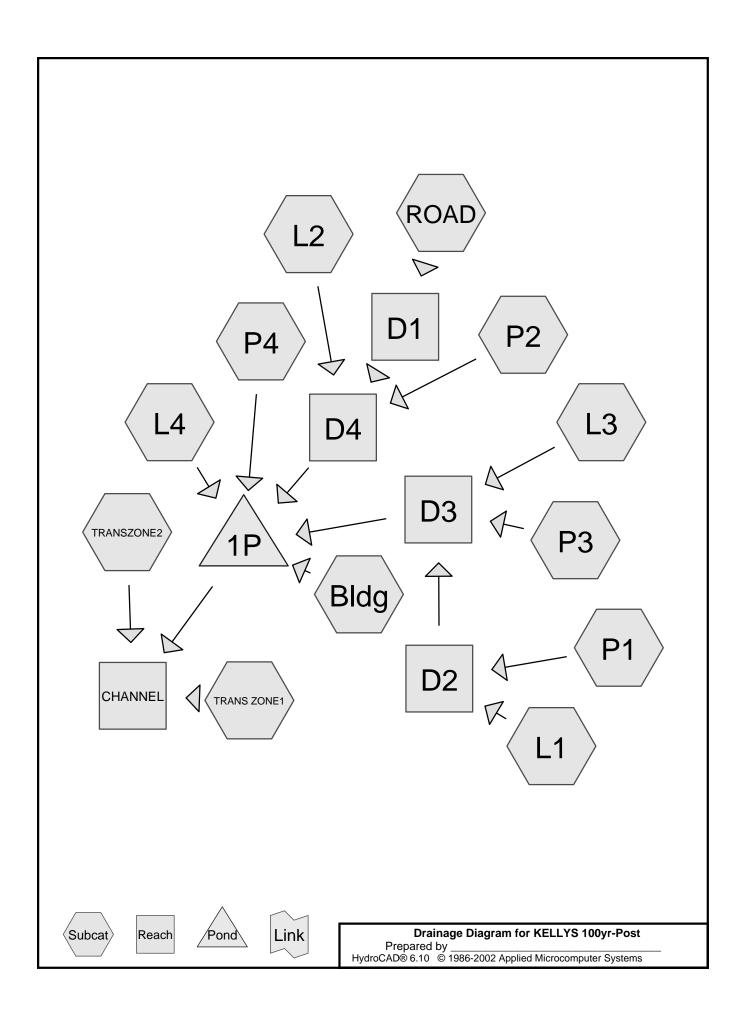
5.00' x 4.00' deep Parabolic Channel, n= 0.025 Length= 451.0' Slope= 0.0420 '/'

Reach CHANNEL: R1



Post Development Stage

Run off Calculations



Prepared by _____

HydroCAD® 6.10 s/n 002204 © 1986-2002 Applied Microcomputer Systems

Time span=0.00-20.00 hrs, dt=0.01 hrs, 2001 points
Runoff by SCS TR-20 method, UH=SCS, Type II 24-hr Rainfall=7.90"
Reach routing by Stor-Ind+Trans method - Pond routing by Stor-Ind method

Subcatchment Bldg: From Building Roof Runoff Area=10,780 sf Runoff Depth=7.28"

Length=180' Tc=2.3 min CN=98 Runoff= 3.13 cfs 0.150 af

Subcatchment L1: From 5' Landscape- South Boundary Runoff Area=1,609 sf Runoff Depth=3.94"

Length=200' Tc=1.1 min CN=69 Runoff= 0.33 cfs 0.012 af

Subcatchment L2: 5' wide Grass Strip at Front Runoff Area=2,545 sf Runoff Depth=3.94"

Length=200' Tc=1.1 min CN=69 Runoff= 0.53 cfs 0.019 af

Subcatchment L3: 5' Grass strip along Parking-South Runoff Area=1,610 sf Runoff Depth=3.94"

Length=120' Tc=0.9 min CN=69 Runoff= 0.34 cfs 0.012 af

Subcatchment L4: 5' Landscape at Rear area Runoff Area=3,398 sf Runoff Depth=3.94"

Length=120' Tc=1.2 min CN=69 Runoff= 0.70 cfs 0.026 af

Subcatchment P1: From Entrance Dway area Runoff Area=9,708 sf Runoff Depth=7.28"

Length=200' Tc=1.1 min CN=98 Runoff= 2.91 cfs 0.135 af

Subcatchment P2: From Front parking area Runoff Area=10,772 sf Runoff Depth=7.28"

Length=200' Tc=1.1 min CN=98 Runoff= 3.23 cfs 0.150 af

Subcatchment P3: From Mid-Parking area at S boundary Runoff Area=12,990 sf Runoff Depth=7.28"

Length=200' Tc=1.6 min CN=98 Runoff= 3.85 cfs 0.181 af

Subcatchment P4: From paved Area around pond

Runoff Area=7,404 sf Runoff Depth=7.28"

Length=150' Tc=1.5 min CN=98 Runoff= 2.20 cfs 0.103 af

Subcatchment ROAD: From Curb Inlet at Road Runoff Area=2,576 sf Runoff Depth=7.28"

Length=170' Tc=1.6 min CN=98 Runoff= 0.76 cfs 0.036 af

Subcatchment TRANS ZONE1: Along Trans.Zone from Hway Runoff Area=23,178 sf Runoff Depth=3.92"

Length=450' Tc=19.7 min CN=69 Runoff= 2.55 cfs 0.174 af

Subcatchment TRANSZONE2: From NW Transitional Zone Runoff Area=9,423 sf Runoff Depth=3.93"

Length=200' Tc=13.3 min CN=69 Runoff= 1.27 cfs 0.071 af

Reach CHANNEL: Natural Channel Peak Depth= 0.65' Max Vel= 7.9 fps Inflow= 12.31 cfs 0.934 af

n=0.025 L=75.0' S=0.0600 '/' Capacity=834.29 cfs Outflow= 12.30 cfs 0.934 af

Reach D1: 15" Pipe From Road Peak Depth= 0.21' Max Vel= 5.5 fps Inflow= 0.76 cfs 0.036 af

D=15.0" n=0.019 L=200.0' S=0.0750 '/' Capacity=12.10 cfs Outflow= 0.75 cfs 0.036 af

Reach D2: 18" from Dway Entrance area Peak Depth= 1.08' Max Vel= 2.3 fps Inflow= 3.24 cfs 0.147 af

D=18.0" n=0.019 L=115.0' S=0.0026'/' Capacity=3.67 cfs Outflow= 3.15 cfs 0.147 af

Prepared by

HydroCAD® 6.10 s/n 002204 © 1986-2002 Applied Microcomputer Systems

Peak Depth= 0.79' Max Vel= 6.2 fps Inflow= 7.23 cfs 0.340 af Reach D3: 24" pipe Near Ramp to Pond D=24.0" n=0.019 L=140.0' S=0.0196 '/' Capacity=21.69 cfs Outflow= 7.17 cfs 0.340 af

Reach D4: 18" from mid-parkway on N- BoulfdakyDepth= 0.71' Max Vel= 4.4 fps Inflow= 4.46 cfs 0.205 af D=24.0" n=0.019 L=250.0' S=0.0112 '/' Capacity=16.38 cfs Outflow= 4.35 cfs 0.205 af

Pond 1P: Detention Pond Peak Storage= 12,961 cf @ 951.28' Inflow= 17.35 cfs 0.824 af Primary= 9.26 cfs 0.690 af Outflow= 9.26 cfs 0.690 af

Total Runoff Area = 2.204 ac Runoff Volume = 1.069 af Average Runoff Depth = 5.82"

Prepared by _____

HydroCAD® 6.10 s/n 002204 © 1986-2002 Applied Microcomputer Systems

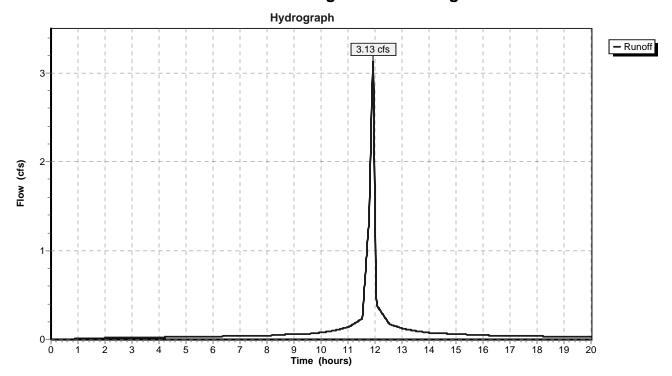
Subcatchment Bldg: From Building Roof

Runoff = 3.13 cfs @ 11.93 hrs, Volume= 0.150 af, Depth= 7.28"

Runoff by SCS TR-20 method, UH=SCS, Time Span= 0.00-20.00 hrs, dt= 0.01 hrs Type II 24-hr Rainfall=7.90"

 Α	rea (sf)	CN	Description		
	10,780	98	Paved roofs	3	
Tc (min)	Length (feet)	Slope (ft/ft)	•	Capacity (cfs)	Description
 2.3	180	0.0100	1.3		Sheet Flow, From Roof Smooth surfaces n= 0.011 P2= 4.10"

Subcatchment Bldg: From Building Roof



Prepared by _____

HydroCAD® 6.10 s/n 002204 © 1986-2002 Applied Microcomputer Systems

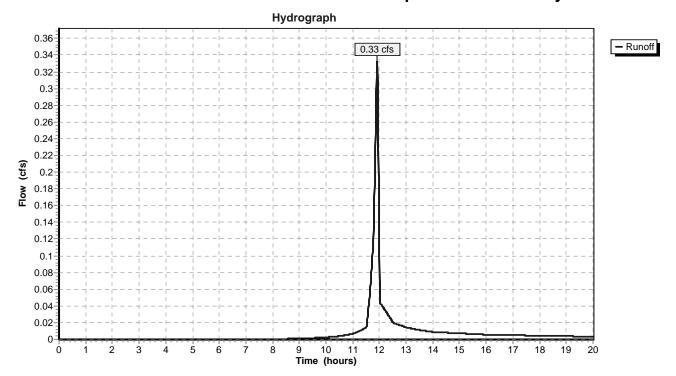
Subcatchment L1: From 5' Landscape- South Boundary

Runoff = 0.33 cfs @ 11.91 hrs, Volume= 0.012 af, Depth= 3.94"

Runoff by SCS TR-20 method, UH=SCS, Time Span= 0.00-20.00 hrs, dt= 0.01 hrs Type II 24-hr Rainfall=7.90"

 Α	rea (sf)	CN	Description							
	1,609	69	69 50-75% Grass cover, Fair, HSG B							
Tc (min)	Length (feet)	Slope (ft/ft)	Velocity (ft/sec)	Capacity (cfs)	Description					
1.1	200	0.0700	3.0		Sheet Flow, L4 Smooth surfaces	n= 0.011	P2= 4.10"			

Subcatchment L1: From 5' Landscape- South Boundary



Prepared by _____

HydroCAD® 6.10 s/n 002204 © 1986-2002 Applied Microcomputer Systems

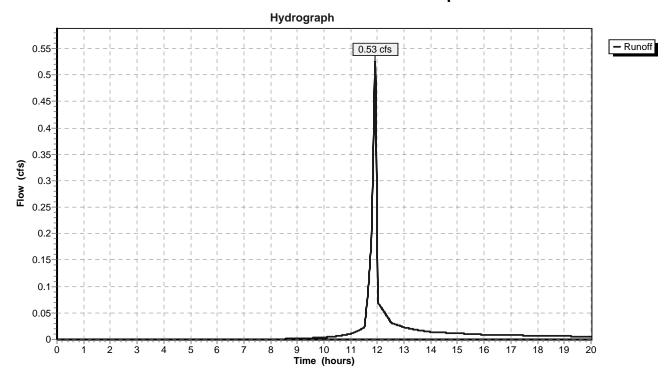
Subcatchment L2: 5' wide Grass Strip at Front

Runoff = 0.53 cfs @ 11.91 hrs, Volume= 0.019 af, Depth= 3.94"

Runoff by SCS TR-20 method, UH=SCS, Time Span= 0.00-20.00 hrs, dt= 0.01 hrs Type II 24-hr Rainfall=7.90"

 Α	rea (sf)	CN	Description							
	2,545	69	50-75% Grass cover, Fair, HSG B							
 Tc (min)	Length (feet)	Slope (ft/ft)	,	Capacity (cfs)	Description					
1.1	200	0.0750	3.0		Sheet Flow, L2 Smooth surfaces	n= 0.011	P2= 4.10"			

Subcatchment L2: 5' wide Grass Strip at Front



Prepared by _____

HydroCAD® 6.10 s/n 002204 © 1986-2002 Applied Microcomputer Systems

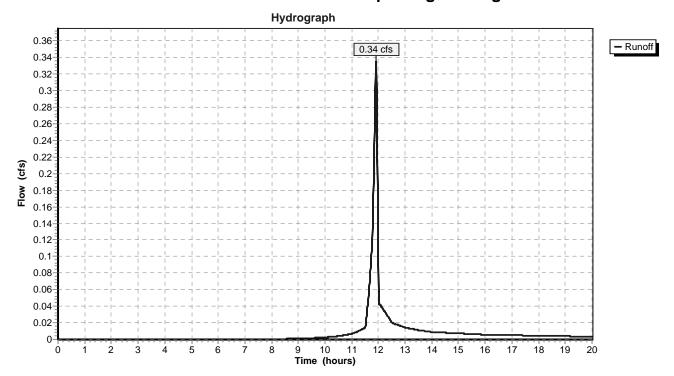
Subcatchment L3: 5' Grass strip along Parking-South

Runoff = 0.34 cfs @ 11.91 hrs, Volume= 0.012 af, Depth= 3.94"

Runoff by SCS TR-20 method, UH=SCS, Time Span= 0.00-20.00 hrs, dt= 0.01 hrs Type II 24-hr Rainfall=7.90"

 Α	rea (sf)	CN	Description							
	1,610	69	69 50-75% Grass cover, Fair, HSG B							
Tc (min)	Length (feet)	Slope (ft/ft)	,	Capacity (cfs)	Description					
0.9	120	0.0400	2.1		Sheet Flow, L3 Smooth surfaces	n= 0.011	P2= 4.10"			

Subcatchment L3: 5' Grass strip along Parking-South



Prepared by _____

HydroCAD® 6.10 s/n 002204 © 1986-2002 Applied Microcomputer Systems

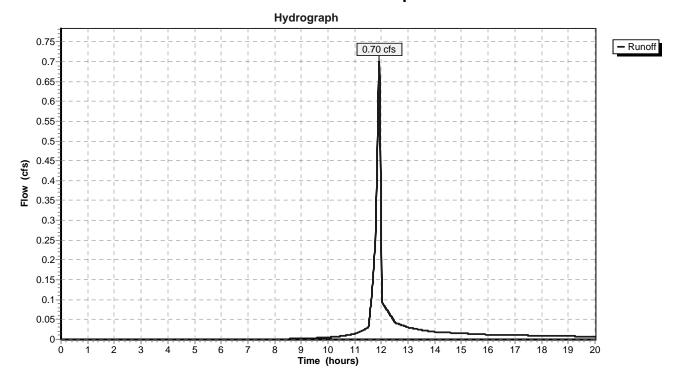
Subcatchment L4: 5' Landscape at Rear area

Runoff = 0.70 cfs @ 11.92 hrs, Volume= 0.026 af, Depth= 3.94"

Runoff by SCS TR-20 method, UH=SCS, Time Span= 0.00-20.00 hrs, dt= 0.01 hrs Type II 24-hr Rainfall=7.90"

A	rea (sf)	CN	Description							
	3,398	69	50-75% Gra	0-75% Grass cover, Fair, HSG B						
Tc (min)	Length (feet)	Slope (ft/ft)	,	Capacity (cfs)	Description					
1.2	120	0.0200	1.6		Sheet Flow, L5 Smooth surfaces	n= 0.011	P2= 4.10"			

Subcatchment L4: 5' Landscape at Rear area



Prepared by _____

HydroCAD® 6.10 s/n 002204 © 1986-2002 Applied Microcomputer Systems

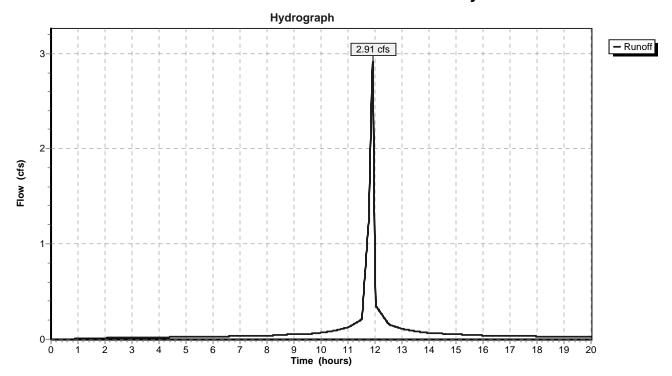
Subcatchment P1: From Entrance Dway area

Runoff = 2.91 cfs @ 11.91 hrs, Volume= 0.135 af, Depth= 7.28"

Runoff by SCS TR-20 method, UH=SCS, Time Span= 0.00-20.00 hrs, dt= 0.01 hrs Type II 24-hr Rainfall=7.90"

Α	rea (sf)	CN	Description			
	9,708	98	Paved park	ing		
Tc (min)	Length (feet)	Slope (ft/ft)	Velocity (ft/sec)	Capacity (cfs)	Description	
1.1	200	0.0750	3.0		Sheet Flow, P4 Smooth surfaces n= 0.011 P2= 4.10"	

Subcatchment P1: From Entrance Dway area



Prepared by _____

HydroCAD® 6.10 s/n 002204 © 1986-2002 Applied Microcomputer Systems

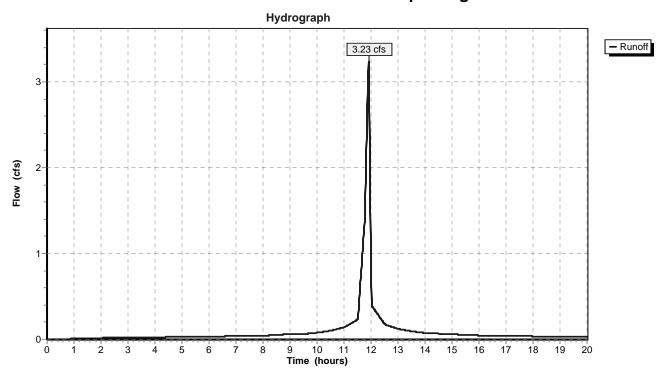
Subcatchment P2: From Front parking area

Runoff = 3.23 cfs @ 11.91 hrs, Volume= 0.150 af, Depth= 7.28"

Runoff by SCS TR-20 method, UH=SCS, Time Span= 0.00-20.00 hrs, dt= 0.01 hrs Type II 24-hr Rainfall=7.90"

_	Α	rea (sf)	CN	Description					
		10,772	98	Paved park	ing & roofs				
	Tc (min)	Length (feet)	Slope (ft/ft	•	Capacity (cfs)	Description			
	1.1	200	0.0750	3.0		Sheet Flow, P2 Smooth surfaces	n= 0.011	P2= 4.10"	

Subcatchment P2: From Front parking area



Prepared by _____

HydroCAD® 6.10 s/n 002204 © 1986-2002 Applied Microcomputer Systems

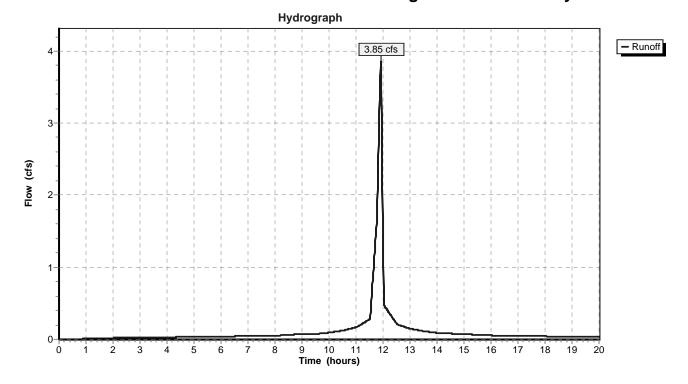
Subcatchment P3: From Mid-Parking area at S boundary

Runoff = 3.85 cfs @ 11.92 hrs, Volume= 0.181 af, Depth= 7.28"

Runoff by SCS TR-20 method, UH=SCS, Time Span= 0.00-20.00 hrs, dt= 0.01 hrs Type II 24-hr Rainfall=7.90"

_	Α	rea (sf)	CN I	Description					
		12,990	98						
	Tc (min)	Length (feet)	Slope (ft/ft)	Velocity (ft/sec)	Capacity (cfs)	Description			
	1.6	200	0.0300	2.1		Sheet Flow, P3 Smooth surfaces r	n= 0.011	P2= 4.10"	

Subcatchment P3: From Mid-Parking area at S boundary



Prepared by _____

HydroCAD® 6.10 s/n 002204 © 1986-2002 Applied Microcomputer Systems

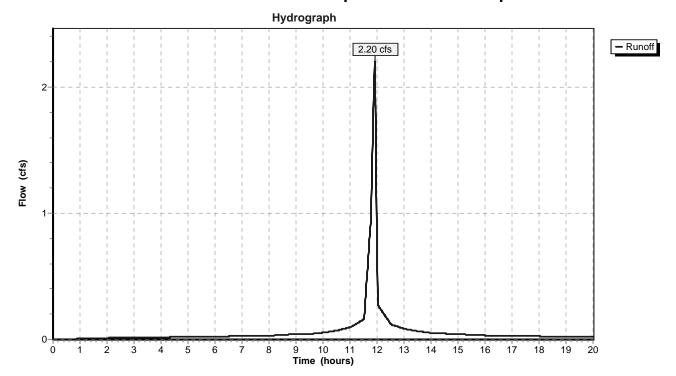
Subcatchment P4: From paved Area around pond

Runoff = 2.20 cfs @ 11.92 hrs, Volume= 0.103 af, Depth= 7.28"

Runoff by SCS TR-20 method, UH=SCS, Time Span= 0.00-20.00 hrs, dt= 0.01 hrs Type II 24-hr Rainfall=7.90"

_	Α	rea (sf)	CN	Description					
		7,404	98	Paved park	ing & roofs				
	Tc (min)	Length (feet)	Slope (ft/ft)	,	Capacity (cfs)	Description			
	1.5	150	0.0200	1.7		Sheet Flow, Smooth surfaces	n= 0.011	P2= 4.10"	

Subcatchment P4: From paved Area around pond



HydroCAD® 6.10 s/n 002204 © 1986-2002 Applied Microcomputer Systems

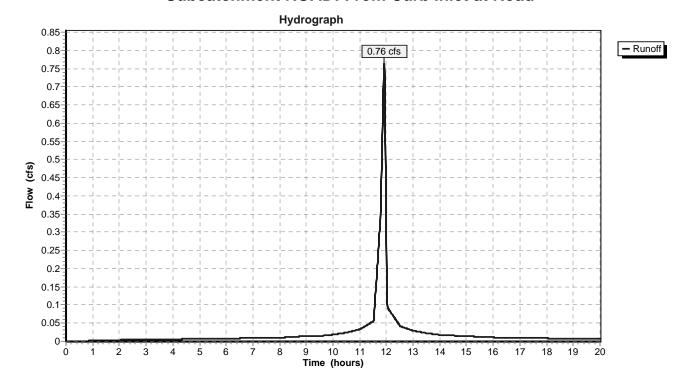
Subcatchment ROAD: From Curb Inlet at Road

Runoff = 0.76 cfs @ 11.92 hrs, Volume= 0.036 af, Depth= 7.28"

Runoff by SCS TR-20 method, UH=SCS, Time Span= 0.00-20.00 hrs, dt= 0.01 hrs Type II 24-hr Rainfall=7.90"

	Α	rea (sf)	CN I	Description		
2,576 98 Paved roads w/curbs & sewers						sewers
	Tc (min)	Length (feet)	Slope (ft/ft)	Velocity (ft/sec)	Capacity (cfs)	Description
	1.6	170	0.0200	1.7		Sheet Flow, From ROad Smooth surfaces n= 0.011 P2= 4.10"

Subcatchment ROAD: From Curb Inlet at Road



Prepared by _____

HydroCAD® 6.10 s/n 002204 © 1986-2002 Applied Microcomputer Systems

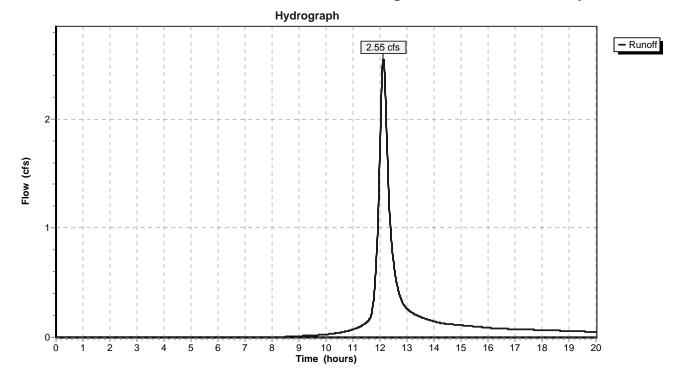
Subcatchment TRANS ZONE1: Along Trans.Zone from Hway

Runoff = 2.55 cfs @ 12.12 hrs, Volume= 0.174 af, Depth= 3.92"

Runoff by SCS TR-20 method, UH=SCS, Time Span= 0.00-20.00 hrs, dt= 0.01 hrs Type II 24-hr Rainfall=7.90"

 Α	rea (sf)	CN E	Description		
	23,178	69 5	0-75% Gra	ass cover, F	Fair, HSG B
Tc (min)	Length (feet)	Slope (ft/ft)	Velocity (ft/sec)	Capacity (cfs)	Description
18.4	300	0.0700	0.3		Sheet Flow, From Hway Entrance
1.3	150	0.0700	1.9		Grass: Dense n= 0.240 P2= 4.10" Shallow Concentrated Flow, Mid of Souther Trans.zone Short Grass Pasture Kv= 7.0 fps
19.7	450	Total			

Subcatchment TRANS ZONE1: Along Trans.Zone from Hway



Prepared by _____

HydroCAD® 6.10 s/n 002204 © 1986-2002 Applied Microcomputer Systems

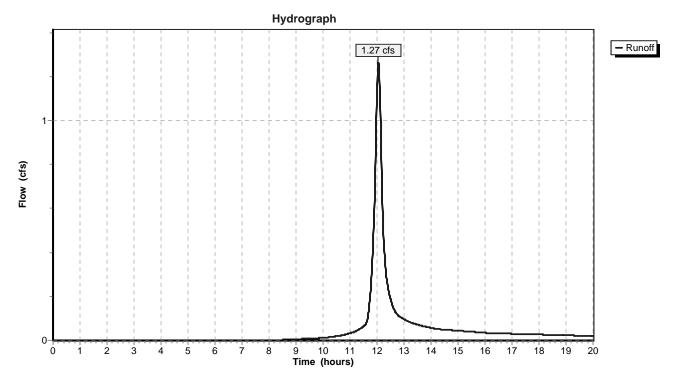
Subcatchment TRANSZONE2: From NW Transitional Zone

Runoff = 1.27 cfs @ 12.05 hrs, Volume= 0.071 af, Depth= 3.93"

Runoff by SCS TR-20 method, UH=SCS, Time Span= 0.00-20.00 hrs, dt= 0.01 hrs Type II 24-hr Rainfall=7.90"

A	rea (sf)	CN	Description			
	9,423	Fair, HSG B				
Tc (min)	Length (feet)	Slope (ft/ft	e Velocity) (ft/sec)	Capacity (cfs)	Description	
13.3	200	0.0700	0.3		Sheet Flow, ZONE Grass: Dense n= 0.240 P2= 4.10"	

Subcatchment TRANSZONE2: From NW Transitional Zone



Prepared by _____

HydroCAD® 6.10 s/n 002204 © 1986-2002 Applied Microcomputer Systems

Reach CHANNEL: Natural Channel

Inflow Area = 2.204 ac, Inflow Depth = 5.09"

Inflow = 12.31 cfs @ 12.03 hrs, Volume= 0.934 af

Outflow = 12.30 cfs @ 12.03 hrs, Volume= 0.934 af, Atten= 0%, Lag= 0.3 min

Routing by Stor-Ind+Trans method, Time Span= 0.00-20.00 hrs, dt= 0.01 hrs

Max. Velocity= 7.9 fps, Min. Travel Time= 0.2 min Avg. Velocity = 3.0 fps, Avg. Travel Time= 0.4 min

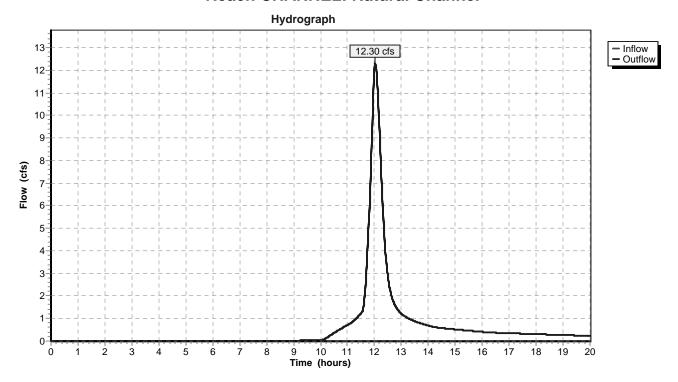
Peak Depth= 0.65'

Capacity at bank full= 834.29 cfs

Inlet Invert= 944.00', Outlet Invert= 939.50'

10.00' x 5.00' deep Parabolic Channel, n= 0.025 Length= 75.0' Slope= 0.0600 '/'

Reach CHANNEL: Natural Channel



Prepared by _____

HydroCAD® 6.10 s/n 002204 © 1986-2002 Applied Microcomputer Systems

Reach D1: 15" Pipe From Road

Inflow Area = 0.059 ac, Inflow Depth = 7.28"

Inflow = 0.76 cfs @ 11.92 hrs, Volume= 0.036 af

Outflow = 0.75 cfs @ 11.93 hrs, Volume= 0.036 af, Atten= 1%, Lag= 1.0 min

Routing by Stor-Ind+Trans method, Time Span= 0.00-20.00 hrs, dt= 0.01 hrs

Max. Velocity= 5.5 fps, Min. Travel Time= 0.6 min Avg. Velocity = 1.6 fps, Avg. Travel Time= 2.1 min

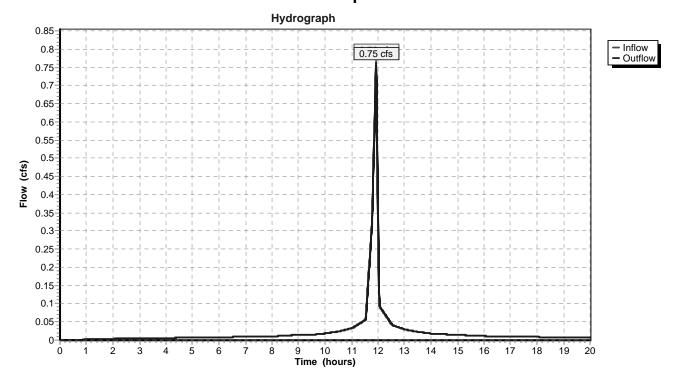
Peak Depth= 0.21'

Capacity at bank full= 12.10 cfs

Inlet Invert= 968.00', Outlet Invert= 953.00'

15.0" Diameter Pipe n= 0.019 Length= 200.0' Slope= 0.0750 '/'

Reach D1: 15" Pipe From Road



Prepared by _____

HydroCAD® 6.10 s/n 002204 © 1986-2002 Applied Microcomputer Systems

Reach D2: 18" from Dway Entrance area

Inflow Area = 0.260 ac, Inflow Depth = 6.81"

Inflow = 3.24 cfs @ 11.91 hrs, Volume= 0.147 af

Outflow = 3.15 cfs @ 11.93 hrs, Volume= 0.147 af, Atten= 3%, Lag= 1.3 min

Routing by Stor-Ind+Trans method, Time Span= 0.00-20.00 hrs, dt= 0.01 hrs

Max. Velocity= 2.3 fps, Min. Travel Time= 0.8 min Avg. Velocity = 0.7 fps, Avg. Travel Time= 2.6 min

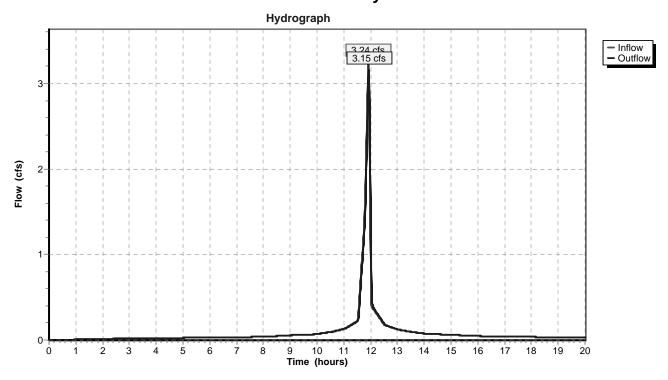
Peak Depth= 1.08'

Capacity at bank full= 3.67 cfs

Inlet Invert= 953.50', Outlet Invert= 953.20'

18.0" Diameter Pipe n= 0.019 Length= 115.0' Slope= 0.0026 '/'

Reach D2: 18" from Dway Entrance area



Prepared by _____

HydroCAD® 6.10 s/n 002204 © 1986-2002 Applied Microcomputer Systems

Reach D3: 24" pipe Near Ramp to Pond

Inflow Area = 0.595 ac, Inflow Depth = 6.86"

Inflow = 7.23 cfs @ 11.92 hrs, Volume= 0.340 af

Outflow = 7.17 cfs @ 11.93 hrs, Volume= 0.340 af, Atten= 1%, Lag= 0.6 min

Routing by Stor-Ind+Trans method, Time Span= 0.00-20.00 hrs, dt= 0.01 hrs

Max. Velocity= 6.2 fps, Min. Travel Time= 0.4 min Avg. Velocity = 1.8 fps, Avg. Travel Time= 1.3 min

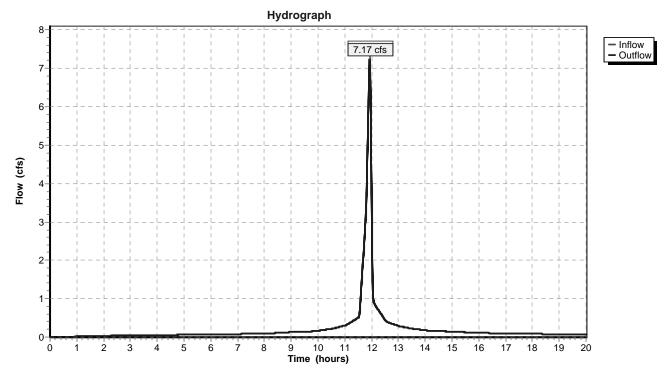
Peak Depth= 0.79'

Capacity at bank full= 21.69 cfs

Inlet Invert= 951.75', Outlet Invert= 949.00'

24.0" Diameter Pipe n= 0.019 Length= 140.0' Slope= 0.0196 '/'

Reach D3: 24" pipe Near Ramp to Pond



Prepared by _____

HydroCAD® 6.10 s/n 002204 © 1986-2002 Applied Microcomputer Systems

Reach D4: 18" from mid-parkway on N- Boundary

Inflow Area = 0.365 ac, Inflow Depth = 6.74"

Inflow = 4.46 cfs @ 11.91 hrs, Volume= 0.205 af

Outflow = 4.35 cfs @ 11.94 hrs, Volume= 0.205 af, Atten= 3%, Lag= 1.5 min

Routing by Stor-Ind+Trans method, Time Span= 0.00-20.00 hrs, dt= 0.01 hrs

Max. Velocity= 4.4 fps, Min. Travel Time= 0.9 min Avg. Velocity = 1.3 fps, Avg. Travel Time= 3.2 min

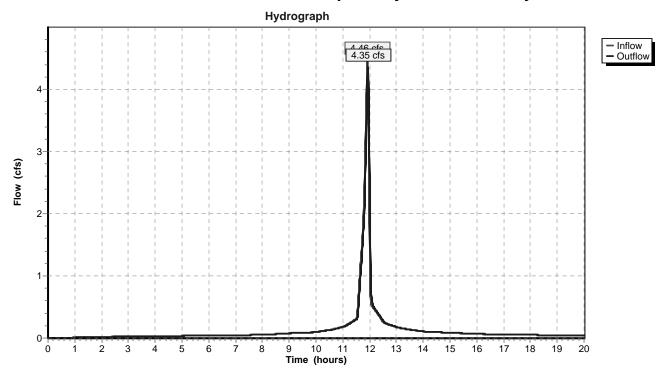
Peak Depth= 0.71'

Capacity at bank full= 16.38 cfs

Inlet Invert= 951.80', Outlet Invert= 949.00'

24.0" Diameter Pipe n= 0.019 Length= 250.0' Slope= 0.0112 '/'

Reach D4: 18" from mid-parkway on N- Boundary



Prepared by _____

HydroCAD® 6.10 s/n 002204 © 1986-2002 Applied Microcomputer Systems

Pond 1P: Detention Pond

Inflow Area = 1.455 ac, Inflow Depth = 6.79"

Inflow = 17.35 cfs @ 11.93 hrs, Volume= 0.824 af

Outflow = 9.26 cfs @ 12.00 hrs, Volume= 0.690 af, Atten= 47%, Lag= 4.1 min

Primary = 9.26 cfs @ 12.00 hrs, Volume= 0.690 af

Routing by Stor-Ind method, Time Span= 0.00-20.00 hrs, dt= 0.01 hrs

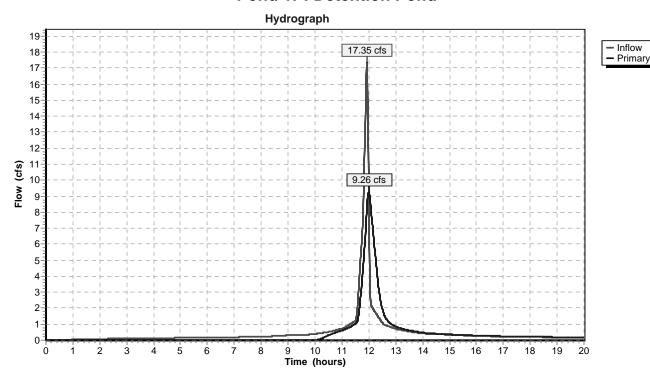
Peak Elev= 951.28' Surf.Area= 2,455 sf Storage= 12,961 cf Plug-Flow detention time= 119.2 min calculated for 0.689 af (84% of inflow) Storage and wetted areas determined by Prismatic sections

Elevation (feet)	Surf.Area (sg-ft)	Inc.Store (cubic-feet)	Cum.Store (cubic-feet)	
946.00	2,455	0	0	
952.00	2.455	14.730	14.730	

Primary OutFlow Max=9.25 cfs @ 12.00 hrs HW=951.28' (Free Discharge) 1=15" Pipe (Controls 9.25 cfs)

#_	Routing	Invert	Outlet Devices	
1	Primary	948.20'	15.0" Vert. 15" Pipe	C= 0.600

Pond 1P: Detention Pond



Summary of the Calculations

The peak discharge from the site onto the existing channel in the Pre- Development Stage = 13.50 cfs

The peak discharge from the site onto the existing channel in the Post- Development Stage = 12.31 cfs

Prepared by _____

HydroCAD® 6.10 s/n 002204 © 1986-2002 Applied Microcomputer Systems

Reach CHANNEL: R1

Inflow Area = 2.230 ac, Inflow Depth = 3.93"

Inflow = 13.50 cfs @ 12.03 hrs, Volume= 0.731 af

Outflow = 13.08 cfs @ 12.06 hrs, Volume= 0.730 af, Atten= 3%, Lag= 1.6 min

Routing by Stor-Ind+Trans method, Time Span= 5.00-20.00 hrs, dt= 0.05 hrs

Max. Velocity= 7.8 fps, Min. Travel Time= 1.0 min Avg. Velocity = 2.9 fps, Avg. Travel Time= 2.6 min

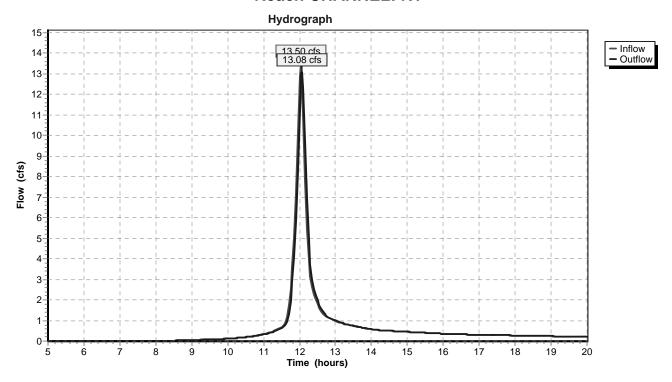
Peak Depth= 1.02'

Capacity at bank full= 198.74 cfs

Inlet Invert= 950.00', Outlet Invert= 931.06'

5.00' x 4.00' deep Parabolic Channel, n= 0.025 Length= 451.0' Slope= 0.0420 '/'

Reach CHANNEL: R1



Prepared by _____

HydroCAD® 6.10 s/n 002204 © 1986-2002 Applied Microcomputer Systems

Reach CHANNEL: Natural Channel

Inflow Area = 2.204 ac, Inflow Depth = 5.09"

Inflow = 12.31 cfs @ 12.03 hrs, Volume= 0.934 af

Outflow = 12.30 cfs @ 12.03 hrs, Volume= 0.934 af, Atten= 0%, Lag= 0.3 min

Routing by Stor-Ind+Trans method, Time Span= 0.00-20.00 hrs, dt= 0.01 hrs

Max. Velocity= 7.9 fps, Min. Travel Time= 0.2 min Avg. Velocity = 3.0 fps, Avg. Travel Time= 0.4 min

Peak Depth= 0.65'

Capacity at bank full= 834.29 cfs

Inlet Invert= 944.00', Outlet Invert= 939.50'

10.00' x 5.00' deep Parabolic Channel, n= 0.025 Length= 75.0' Slope= 0.0600 '/'

Reach CHANNEL: Natural Channel

